

Missouri's VCP: Looking Back to Look Forward

Chris Cady, Ph.D Brownfields/Voluntary Cleanup Program MWCC July 10, 2023

Wayback Machine: 1994

- Netscape Navigator browser released
- O.J. Simpson goes for a drive
- Bill Clinton was President
- Gas: \$1.09/gal

ALSO...

- MO Voluntary Cleanup Law
- Created path for cleanup and redevelopment of contaminated property previously inhibited by Superfund liability
- Place for sites that didn't fit into other programs
- New section created within MDNR's Hazardous Waste Program
- First site enrolled June 1995



First BVCP Application: June 1994 St. Louis City Block 195

- City block in Cupples Station/Busch Stadium area of STL
- White lead manufacturer (mid-1800s)
- Old gas stations (ca. 1930s)
- Large qty of soil classified as haz waste due to lead
- 3 months later, adjacent block added
- Lead Contaminated Soil
 - 1,850 tons Haz Waste
 - 11,200 tons treated onsite to render non-hazardous -> Special Waste
 - 55,000 tons non-haz leadcontaminated soil -> Special Waste





Idle, Vacant Land





10-11

04/02/2013 12:18 pm

Outdated/Unusable Buildings










Buildings With Potential!

















Properties in Great Locations



Doe Run Herculaneum Smelter

- Miss River, Rail and Interstate access
- Ideal location for a port
- Yes, it's *slightly* contaminated!

Jordan Valley Park, Springfield

- Trafficway & JQH Pkwy.
- Next to Hammons Field, Creamery Arts Ctr, Ice Park
- Former Tri-States Service Co. Laundry
- PCE plume in karst



Productive Land



Jordan Valley Innovation Center, Springfield

- Former seed/grain elevator
- Now a business incubator

Walgreens, Lebanon

- Former Car Dealer
- Unregulated tanks



Wait...Operating Businesses? Yes!

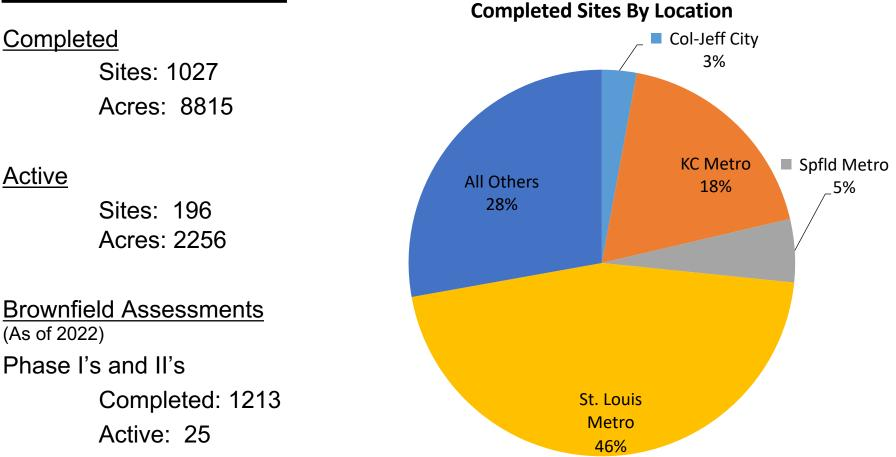




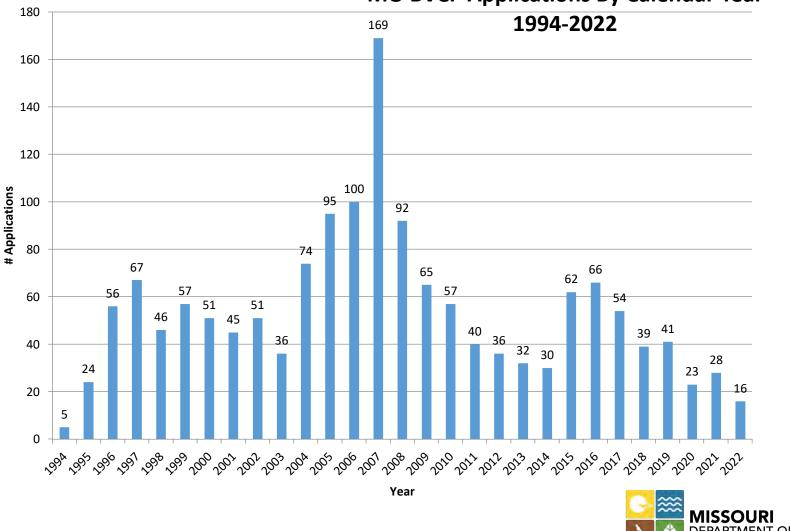
YELLOW3



BVCP Stats '94-'23



Economic Cycles



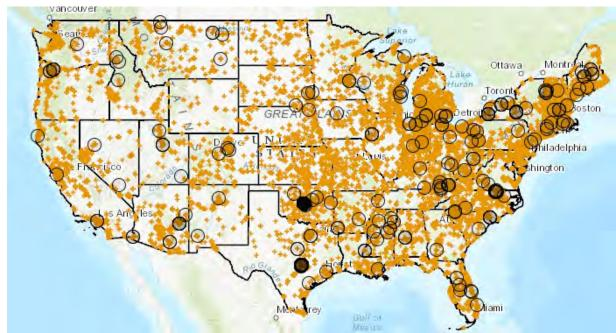
MO BVCP Applications By Calendar Year

MISSOURI DEPARTMENT OF NATURAL RESOURCES



National Perspective: States and Tribes

- Almost every state has a Voluntary Cleanup Program
- Since 2006, states and tribes have:
 - Enrolled an average of 33,727 properties annually
 - Completed 216,362 cleanups
 - Made over 364,599,000 acres ready for reuse



Source: EPA.gov/brownfields



National Perspective: Maturing of Brownfields Program Infrastructure

Development of tools, techniques, resources for

- Site Assessment
- Remediation Technologies
- Reuse Options
- Funding and Technical Assistance

Cleanup and reuse is more possible now than ever before.



Who uses the BVCP?

Industry

Advantage Metals Americraft Carton

Beazer East, Inc.

Bunge Corporation

Cargill Clorox

Cummins Diesel

DST Systems

Energizer Battery

General Electric

Hussmann Corporation

Kop-Coat J. W. Aluminum

Air Products Baker-Hughes Corp. **Buckman Laboratories** Carter-Waters Corp. Chrysler Corp. **Deffenbaugh Industries Emerson Electric** Faultless Starch/Bon Ami Co. H.B. Fuller

IXI Manufactur

IXL Manufacturing



Customers – cont'd

Energy

AmerenUEANR PipelineBP AmocoCasey's General StoresConoco-PhillipsEnbridge PipelinesExplorer PipelineJump OilLaclede Gas/SpireMFAMid-AmericaNooter CorporationQuik TripWilliams Pipeline Co.

Transportation

American Airlines BNSF RR Canadian Pacific RR



Cities, Counties and Regional Authorities

Boonville Branson Cameron Columbia Dellwood **Excelsior Springs** Farmington Ferguson Hannibal Herculaneum Iberia

Jennings Joplin Lake of the Ozarks Local Council Maryville Mayview MOKAN Reg. Council (NW MO) Shelbyville St. Charles St. Joseph Viburnum/Iron Co. R-III Sch. District Warsaw



Innovations & Improvements

- LTS Study
- ESTART
- Hidden Treasures
- Hidden Treasures: Rural Roots
- MRBCA
- Land Use Options


Missouri Long Term Stewardship: Current Practices & Future Recommendations





Regulatory Streamlining

- Petroleum Storage Tanks
- Underground Injection
- Clean Fill
- Landfills
- Red Tape Reduction





Managing Vapor Intrusion Risk for Unknown Future Buildings

- Env. Covenants used to say simply "No buildings"
- Now: What you would need to make sure it's safe.
- Location, depth, contam's actually remaining - each plays a role
- Guinea pig: Ameren Columbia FMGP Site



| Recorded in Boons County, Missouri Date and Time: 09/07/2018 et 08:09:52 AM Instrument #: 2018017543 Book: 4941 Page: 45 Instrument Type: COV Recording Fee: \$144.00 S No. of Pages: 41 Nora Dietzei, Recorder of Deeds |
|--|

(ABOVE SPACE RESERVED FOR RECORDER'S USE)

MONITORING WELL #1

∲\$8-6

METAL STORAGE BUILDING

R


8

S8-

.....

ION

| Document Title: | Environmental Covenant |
|-----------------|--|
| Document Date: | SEPTENDER 7, 2018 |
| Grantor: | Union Electric Co. d/b/a Ameren Missouri, Real Estate Dept., 1901 Chouteau Avenue, St. Louis, MO 63103-3003 |
| Grantee: | Union Electric Co. d/b/a Ameren Missouri, Real Estate Dept., 1901 Chouteau Avenue, St. Louis, MO 63103-3003 |









Green Spaces, Parks and Urban Streams Give Revitalization A Boost

- Numerous sites have used the BA and BVCP programs for:
 - Playgrounds
 - Trails
 - Natural Areas
 - Stream Improvement
- Array of funding sources
- Many benefits:
 - Quality of life
 - Attract new development
 - Transportation
 - Flood Control
 - Stream Health
 - Wildlife Habitat

















FBI? CIA?



What Have We Learned?

- No site is too big or too small
- Some sites are not nearly as much of a problem as they are perceived to be
- Huge array of support available
- Constant maintenance and development required for DNR keep up
- Majority of brownfields are still out there!



Successes And Challenges

- Consistent throughput of sites
- Oversight cost remains low
- LTS Program

- Staffing in the age of 'churnover'
- Emerging Contaminants bring new sites without cleanup standards
- Cleanup Guidance (MRBCA)

Things We're Working On

- Databases & Mapping
 - Replacement for ca. 1999 site database
 - New layers for ESTART map
- MO Risk Based Corrective Action Guidance Revision and Update
 - 2006 guidance & 2009 rule in need of updates
 - Draft revision ready for public comment
 - Cleanup standards (Tier 1 RBTLs) will also be updated - working on this now
 - Expect public notice in coming weeks







Make your site one of the next 1000

Chris Cady, Ph.D. BVCP 573-526-8916 chris.cady@dnr.mo.gov

Website www.missouribrownfields.com E-START Map www.dnr.mo.gov/ESTART

